**APPENDIX 1** 

Southwark Counci southwark.gov.uk

# SOUTHWARK 2017 REVIEW OF POLLING DISTRICTS, POLLING PLACES AND POLLING STATIONS

## Summary of final proposed changes

The LGBCE change from the existing 21 wards to 23 wards has required new polling districts to be redrawn for each ward. This has resulted in 105 polling districts, which is one more than the existing scheme. A total of 98 polling stations will be allocated for these polling districts. 4 polling stations will serve as a double polling station for two polling districts. These stations are:

- Albrighton Community Centre in Champion Hill Ward
- Dulwich Grove United Reformed Church in Goose Green Ward
- Bermondsey Village Hall in London Bridge & West Bermondsey
- Michael Faraday Primary School in Faraday ward

Dockland Settlements Community Centre in Surrey Docks Ward will serve as a triple polling station for the Surrey Docks ward.

The parameters for the process of drawing up the districts were:

- There should be no more than 2500 electors (excluding absent voters) allocated to a particular polling station as per the Electoral Commission's guidance.
- Polling district boundaries to be kept as close as possible to existing boundaries to provide a level of consistency for the voter
- All suitable existing polling stations used in 2017 election to be retained where possible

The electorate totals for all wards and polling districts in this report includes absent voters.

| No | Ward Name                       | Designation | Districts | Stations |
|----|---------------------------------|-------------|-----------|----------|
| 1  | Camberwell Green                | CMG         | 5         | 5        |
| 2  | Nunhead & Queens Road           | NQR         | 5         | 5        |
| 3  | Old Kent Road                   | OKR         | 5         | 5        |
| 4  | Peckham                         | PKM         | 5         | 5        |
| 5  | Peckham Rye                     | PHR         | 4         | 4        |
| 6  | Rye Lane                        | RLN         | 5         | 5        |
| 7  | St Giles                        | SGL         | 6         | 6        |
| 8  | North Bermondsey                | NBM         | 5         | 5        |
| 9  | Rotherhithe                     | RTH         | 5         | 5        |
| 10 | South Bermondsey                | SBM         | 5         | 5        |
| 11 | Surrey Docks                    | SDK         | 5         | 3        |
| 12 | Borough & Bankside              | BNB         | 3         | 3        |
| 13 | Chaucer                         | CHR         | 5         | 5        |
| 14 | Faraday                         | FRD         | 4         | 3        |
| 15 | London Bridge & West Bermondsey | LBW         | 5         | 4        |
| 16 | Newington                       | NTN         | 5         | 5        |
| 17 | North Walworth                  | NWL         | 4         | 4        |
| 18 | St George's                     | SGG         | 3         | 3        |
| 19 | Champion Hill                   | CHH         | 4         | 3        |
| 20 | Dulwich Hill                    | DLH         | 4         | 3        |
| 21 | Dulwich Village                 | DLV         | 4         | 4        |
| 22 | Dulwich Wood                    | DLW         | 4         | 4        |
| 23 | Goose Green                     | GGR         | 5         | 4        |
|    |                                 | Total       | 105       | 98       |

# Number of Polling Districts and Polling Stations per Ward breakdown:

### Situation of Polling Stations:

The final scheme includes 98 new polling stations which have all been assessed and have been deemed suitable to be used as polling stations. 11 existing (old) polling stations have not been included in the new scheme.

| List of 11 New Polling Stations in proposed scheme which are not in existing |
|--|
| (old) scheme:  |

| St George's Cathedral Hall                    | Westminster Bridge Road, London SE1 7HY          |
|---|--|
| Castle Centre leisure Centre                  | 2 St Gabriel Walk, London, SE1 6FG               |
| The Art Academy @ Former<br>Newington Library | 155 Walworth Road, London, SE17 1RS              |
| Osprey Tenants Hall                           | Tawny Way, London SE16 2NW                       |
| Dulwich Leisure Centre                        | 2b Crystal Palace Road, SE22 9HB                 |
| Bellenden Primary School (New Site)           | Dewar street, SE15 4JP                           |
| Keetons TRA Hall                              | 2 Tranton Road, Keetons Estate, London, SE16 4SE |
| Four Squares TRA Hall                         | 1 Marden Square, London, SE16 2HZ                |
| Trinity College Centre                        | 1 Newent Close, London, SE15 6EF                 |
| St Saviours Church, (Copleston<br>Centre)     | Copleston Road, London, SE15 4AN                 |
| The Green Community Centre,                   | Nunhead Green, London SE15 3QQ                   |

# List of 11 Polling Stations from existing scheme which have been removed from final scheme:

| St John`s Primary School               | St Elmos Road, SE16 6SD              |
|--|--------------------------------------|
| The Bede Centre                        | Abbeyfield Road, London, SE16 2BS    |
| Burgess Park Community Sports Pavilion | 106 Cobourg Road, SE5 OJB            |
| Cambridge House And Talbot House       | 1 Addington Square, London, SE5 7JZ  |
| St John`s Church Hall                  | Springall Street, SE15 2TY           |
| Sydenham Hill TRA Hall                 | The Old Laundry, Lapse Wood Walk,    |
|  | SE23 3PR                             |
| Peckham Rye Children`s Playroom        | Peckham Rye Common, Strakers Road,   |
|  | SE15 3UA                             |
| Chumleigh Gardens                      | Albany Road, Burgess Park, SE5 ORJ   |
| Hollington Youth Centre                | 56-60 Comber Grove, SE5 0LD          |
| Harris Academy Bermondsey (HAB         | 55 Southwark Park Road, London, SE16 |
| Theatre)                               | 3TZ                                  |
| Amott Road Baptist Church              | 47 Amott Road, London, SE15 4HU      |

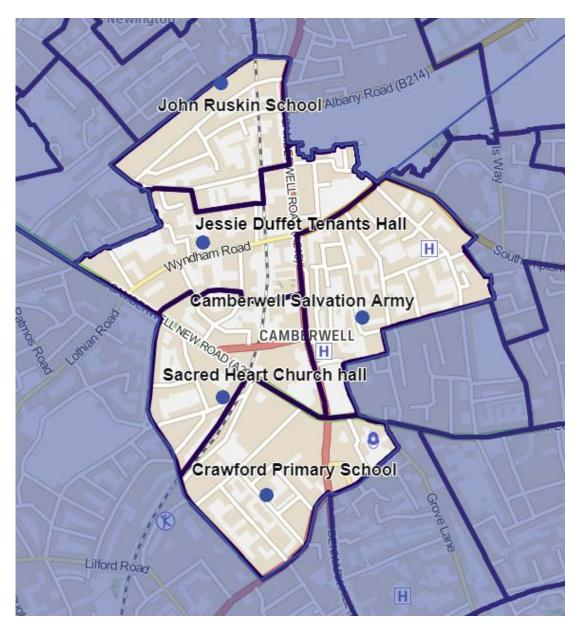
# Proposed Polling Districts and Polling Stations:

#### **Central Southwark**



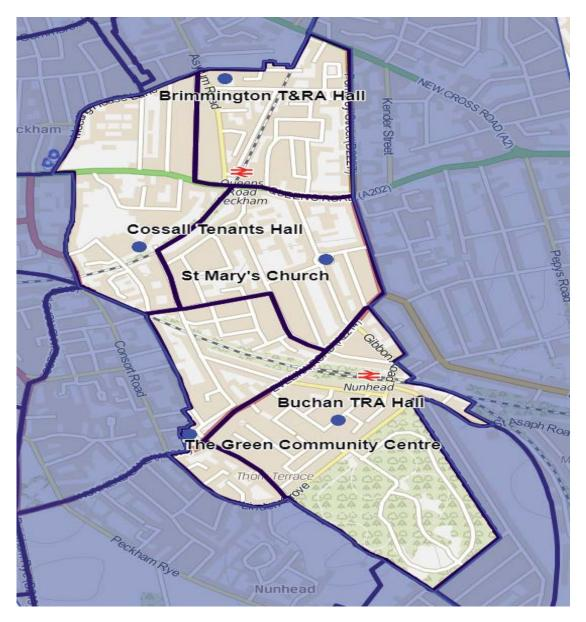
| Ward Name              | Number of Clirs | 2015 Electorate | 2017 Electorate |
|------------------------|-----------------|-----------------|-----------------|
| Camberwell Green       | 3               | 9,941           | 9,684           |
| Nunhead & Queens<br>Rd | 3               | 10,808          | 10,423          |
| Old Kent Road          | 3               | 11,352          | 11,166          |
| Peckham                | 3               | 10,293          | 9,817           |
| Peckham Rye            | 2               | 7,637           | 7,411           |
| Rye Lane               | 3               | 10,525          | 10,362          |
| St Giles               | 3               | 11,935          | 11,133          |

#### **Camberwell Green**



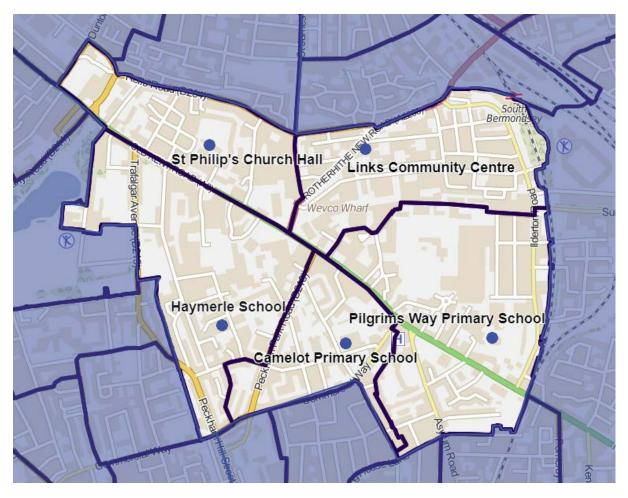
| Camberwell Green            | Address                      | Electorate | Status   |
|-----------------------------|------------------------------|------------|----------|
|                             | 105 Lomond Grove, London,    | 2,450      |          |
| Camberwell Salvation Army   | SE5 7HG                      |            | Existing |
| Sacred Heart church Hall    | 2 Knatchbull Rd, Camberwell, | 1,237      |          |
|                             | London SE5 9QS               |            | Existing |
|                             | (Wyndham Hall), Wyndham      | 2,389      |          |
| Jessie Duffett Tenants Hall | Road, SE5 OUB                |            | Existing |
| John Ruskin Primary School  | John Ruskin Street, SE5 0PQ  | 1,615      | Existing |
| Crawford Primary School     | Crawford Road, SE5 9NF       | 1,993      | Existing |

#### Nunhead & Queen's Road



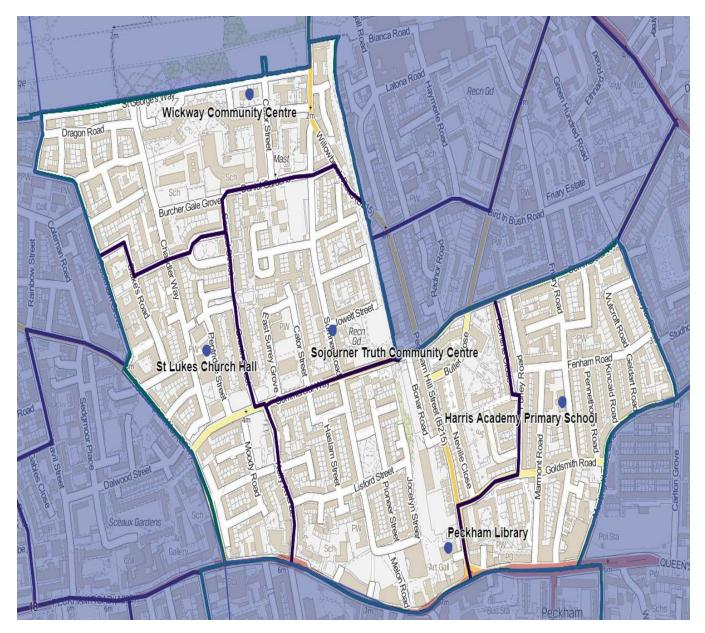
| Nunhead & Queen's Road         | Address                       | Electorate | Status   |
|--------------------------------|-------------------------------|------------|----------|
|                                | Brimmington Estate, 2 Culmore | 2,351      |          |
| Brimmington T&RA Hall          | Road, SE15 2RQ                |            | Existing |
| Cossall Tenants Hall           | 48 Mortlock Close, SE15 2QE   | 2,463      | Existing |
| St Mary's Church and Community | 17 St Mary's Road, Peckham,   | 2,216      |          |
| Centre                         | SE15 2EA                      |            | Existing |
| Buchan TRA Hall                | 21 Buchan Road, London,       | 1,719      |          |
|                                | SE15 3HQ                      |            | Existing |
| The Green Community Centre,    | Nunhead Green, London SE15    | 1,674      |          |
|                                | 3QQ                           |            | New      |

#### Old Kent Road



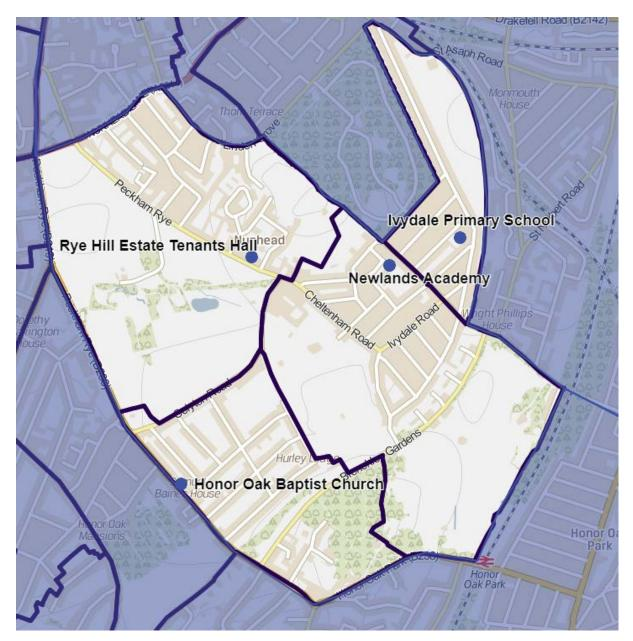
| Old Kent Road               | Address                    | Electorate | Status   |
|-----------------------------|----------------------------|------------|----------|
| Linka Community Contro      | 353 Rotherhithe New Road,  | 2,087      |          |
| Links Community Centre      | SE16 3HF                   |            | Existing |
| St Philip`s Church Hall     | Avondale Square, SE1 5PD   | 2,517      | Existing |
|                             | Haymerle Road, London,     | 2,513      |          |
| Haymerle School             | SE15 6SY                   |            | Existing |
| Camelot Primary School      | Bird In Bush Road, London, | 2,428      |          |
|                             | SE15 1QP                   |            | Existing |
| Pilgrims Way Primary School | Manor Grove, London,       | 1,621      |          |
|                             | SE15 1EF                   |            | Existing |

#### Peckham



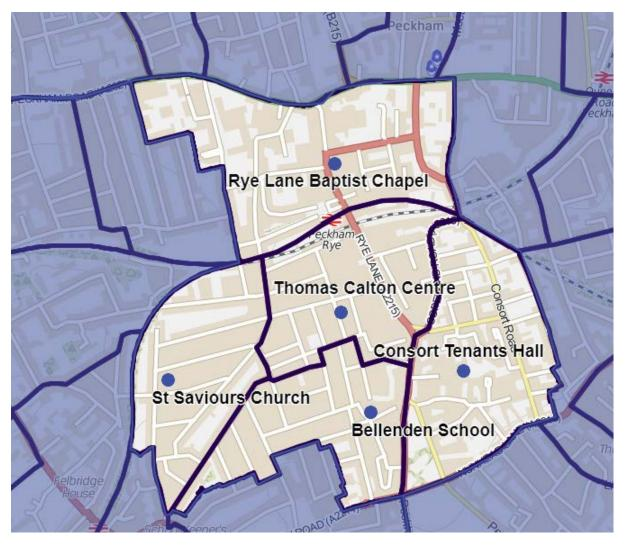
| Peckham                       | Address                           | Electorate | Status   |
|-------------------------------|-----------------------------------|------------|----------|
|                               | Pentridge Street, St Lukes Church | 1,767      |          |
| St Lukes Church Hall          | Hall, SE15 6ED                    |            | Existing |
| Wickway Community Centre      | Entrance on St George`s Way,      | 1,994      |          |
|                               | SE15 6PL                          |            | Existing |
| Sojourner Truth Community     | 161 Summer Deed, SE1E GU          | 1,604      |          |
| Centre                        | 161 Sumner Road, SE15 6LJ         |            | Existing |
| Peckham Library               | Peckham Hill Street, SE15 5JR     | 2,266      | Existing |
|                               | Marmont Road Entrance, London,    | 2,186      |          |
| Harris Academy Primary School | SE15 5TD                          |            | Existing |

#### Peckham Rye



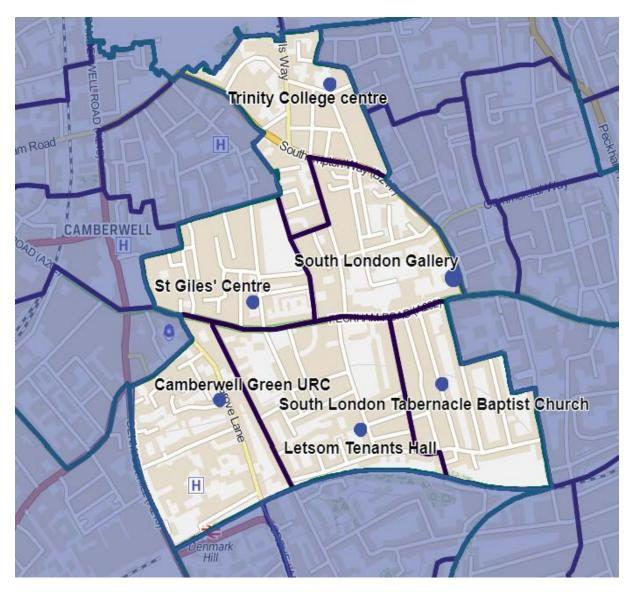
| Peckham Rye                  | Address                         | Electorate | Status   |
|------------------------------|---------------------------------|------------|----------|
| Rye Hill Estate Tenants Hall | 241 Peckham Rye, SE15 3HZ       | 2,571      | Existing |
|                              | Entrance via Rye Road, London,  | 2,062      |          |
| Newlands Academy             | SE15 3AZ                        |            | Existing |
| Ivydale Primary School       | Ivydale Road, Nunhead, SE15 3BU | 1,174      | Existing |
| Honor Oak Baptist Church     | Forest Hill Road, SE22 0SG      | 1,604      | Existing |

#### Rye Lane



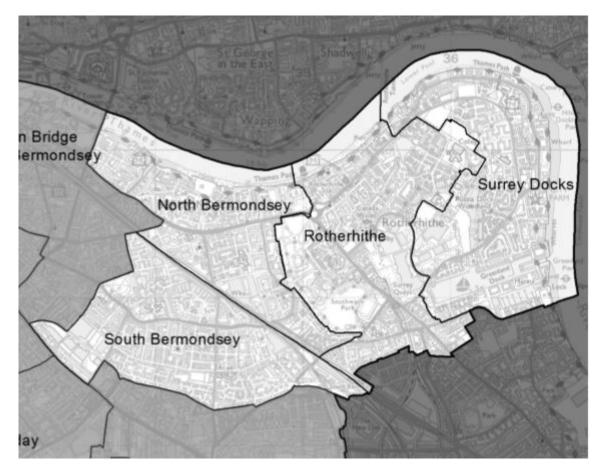
| Rye Lane                       | Address                             | Electorate | Status   |
|--------------------------------|-------------------------------------|------------|----------|
| Due Long Dontist Change        | 59A Rye Lane, Entrance in Cerise    | 2,502      |          |
| Rye Lane Baptist Chapel        | Road, SE15 5EX                      |            | Existing |
| Bellenden Primary School (New  | Dowar streat SE15 41D               | 2,186      |          |
| Site)                          | Dewar street, SE15 4JP              |            | New      |
| Consort Tenants Hall           | 29 Philip Walk, SE15 3NH            | 2,294      | Existing |
| Thomas Calton Centre           | Corner of Alpha Street and Choumert | 1,554      |          |
| momas calton centre            | Road, SE15 4NX                      |            | Existing |
| St Saviours Church, (Copleston | Conjuston Road, London, SE1E (AN)   | 1,826      |          |
| Centre)                        | Copleston Road, London, SE15 4AN    |            | New      |

#### St Giles



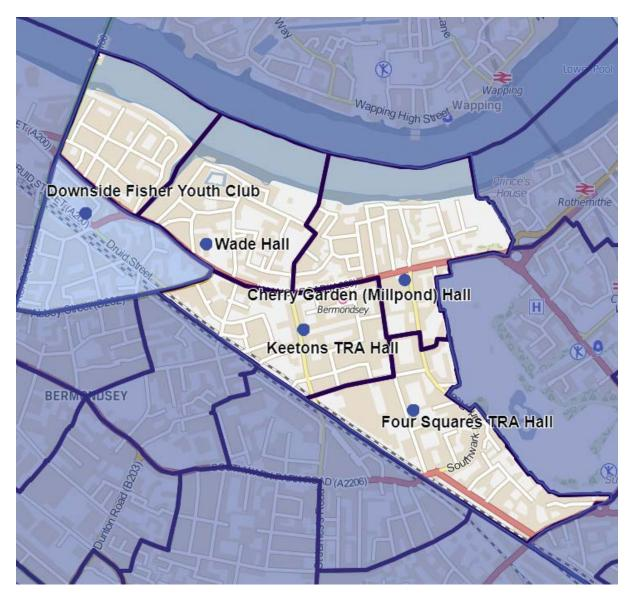
| St Giles                            | Address                      | Electorate | Status   |
|-------------------------------------|------------------------------|------------|----------|
|                                     | 81 Camberwell Church         | 2,033      |          |
| St Giles' Centre                    | Street, Camberwell,          |            |          |
|                                     | London, SE5 8RB              |            | Existing |
| Camberwell Green URC                | Entrance In Love Walk,       | 1,162      |          |
|                                     | Camberwell Green, SE5 8SN    |            | Existing |
| Lettsom Tenants Hall                | 114 Vestry Road, SE5 8PQ     | 2,554      | Existing |
| South London Tabernacle Baptist     | Welton Hall, Bushey Hill     | 1,764      |          |
| Church                              | Road, SE5 8QG                |            | Existing |
| South London Gallery (Clore Studio) | 65-67 Peckham Road,          | 1,947      |          |
| South condon Gallery (Clore Studio) | London, SE5 8UH              |            | Existing |
| Trinity College Centre              | 1 Newent Close, London, SE15 | 1,673      |          |
|                                     | 6EF                          |            | New      |

## North-East Southwark



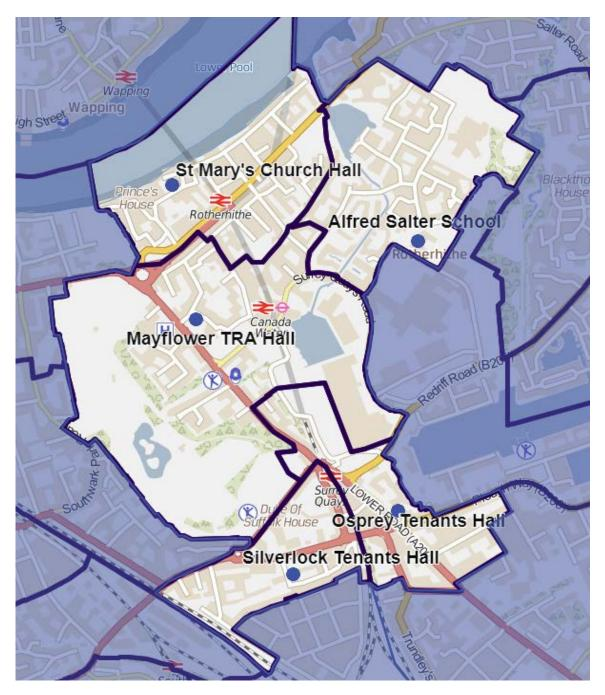
| Ward Name        | Number of Clirs | 2015 Electorate | 2017 Electorate |
|------------------|-----------------|-----------------|-----------------|
| North Bermondsey | 3               | 10,496          | 10,979          |
| Rotherhithe      | 3               | 10,252          | 10,360          |
| South Bermondsey | 3               | 11,559          | 10,905          |
| Surrey Docks     | 3               | 9,172           | 8,721           |

#### North Bermondsey



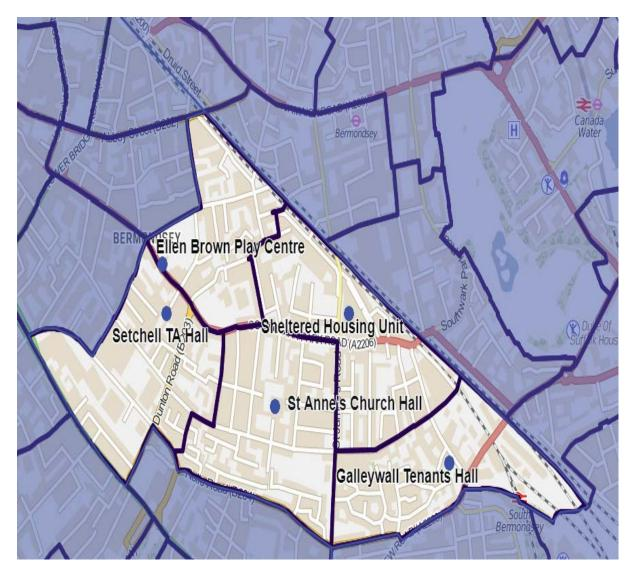
| North Bermondsey                   | Address                             | Electorate | Status   |
|------------------------------------|-------------------------------------|------------|----------|
| Wade Hall                          | Dickens Estate, SE1 2DH             | 2,376      | Existing |
| Downside Fisher Youth Club         | Coxson Place, Druid Street, SE1 2EZ | 2,326      | Existing |
| Cherry Garden Hall (Millpond) Hall | 210A Jamaica Road, SE16 4RT         | 2,017      | Existing |
|                                    | 2 Tranton Road, Keetons Estate,     | 2,242      |          |
| Keetons TRA Hall                   | London, SE16 4SE                    |            | New      |
|                                    | 1 Marden Square, London, SE16       | 2,018      |          |
| Four Squares TRA Hall              | 2HZ                                 |            | New      |

#### Rotherhithe



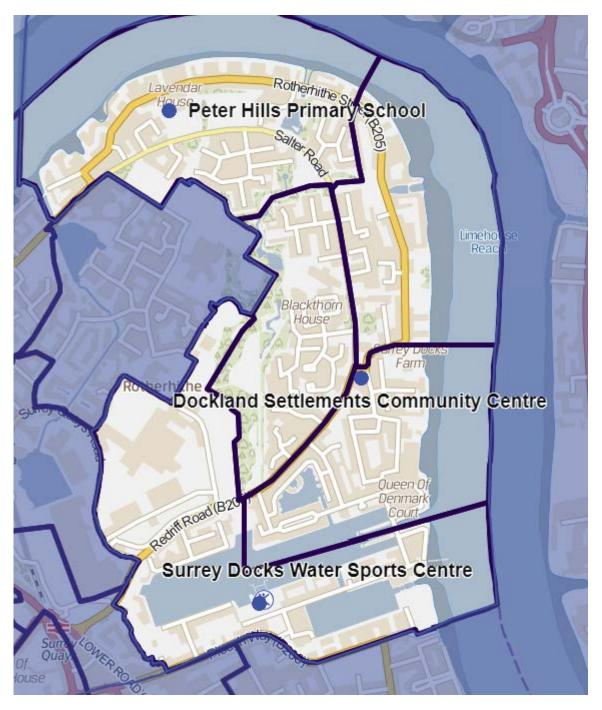
| Rotherhithe             | Address                          | Electorate | Status   |
|-------------------------|----------------------------------|------------|----------|
| St Mary`s Church Hall   | St Marychurch Street, SE16 4JE   | 2,223      | Existing |
| Alfred Salter School    | Quebec Way, London, SE16 7LP     | 2,251      | Existing |
| Mayflower TRA Hall      | Neptune Street, London, SE16 7JP | 2,476      | Existing |
| Silverlock Tenants Hall | Warndon Street, (Off Rotherhithe | 1,906      |          |
|                         | New Rd), SE16 2SB                |            | Existing |
| Osprey Tenants Hall     | Tawny Way, London, SE16 2NW      | 1,504      | New      |

#### South Bermondsey



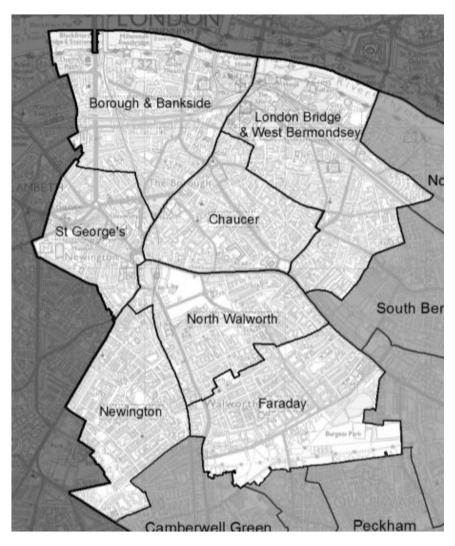
| South Bermondsey         | Address                    | Electorate | Status   |
|--------------------------|----------------------------|------------|----------|
| Setchell TA Hall         | Hazel Way, SE1 5TH         | 2,397      | Existing |
| St Anne`s Church Hall    | Thorburn Square, SE1 5QH   | 2,375      | Existing |
| Sheltered Housing Unit   | 53 Rock Grove Way, London, | 2,361      |          |
|                          | SE16 3UB                   |            | Existing |
| Galleywall Tenants Hall  | Galleywall Road, SE16 3PB  | 1,748      | Existing |
| Ellen Brown Play Centre  | 145 Grange Road, London,   | 2,024      |          |
| Ellen Brown Play Celltre | SE1 3EU                    |            | Existing |

#### **Surrey Docks**



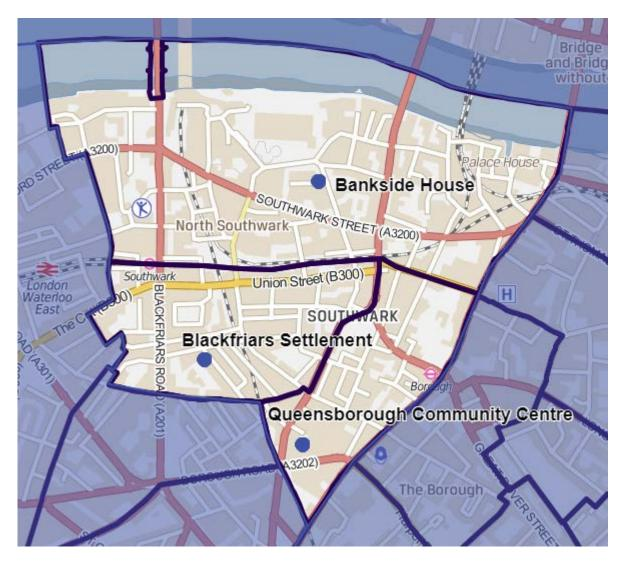
| Surrey Docks  | Address   | Electorate              | Status   |
|---|---|-------------------------|----------|
| Peter Hills Primary School                                | 2 Beatson Walk, SE16 5ED                          | 2,555                   | Existing |
| Dockland Settlements Community<br>Centre <b>(Triple )</b> | 400 Salter Road, Rotherhithe,<br>London, SE16 5LJ | 1392,<br>1164 &<br>1664 | Existing |
| Surrey Docks Water Sports Centre                          | Rope Street, SE16 7SX                             | 1,946                   | Existing |

### **North-West Southwark**



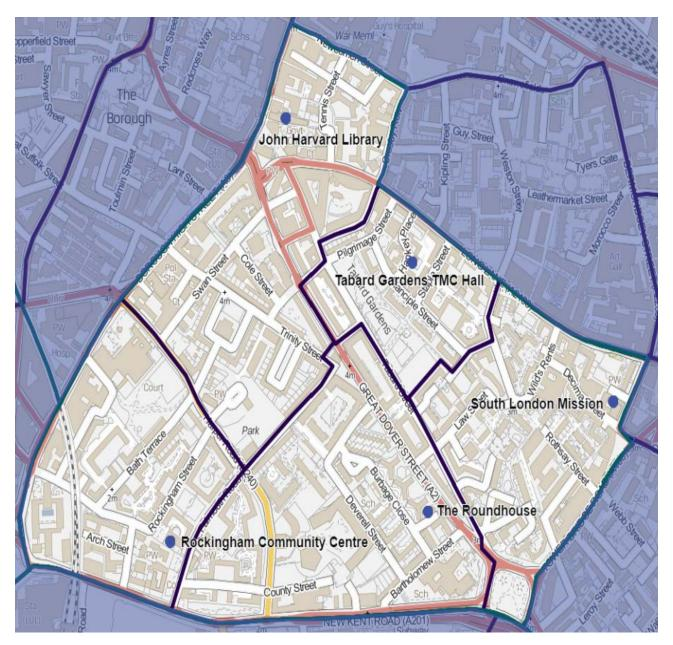
| Ward Name                          | Number of Cllrs | 2015 Electorate | 2017 Electorate |
|------------------------------------|-----------------|-----------------|-----------------|
| Borough & Bankside                 | 3               | 7,106           | 6,209           |
| Chaucer                            | 3               | 10,783          | 9,943           |
| Faraday                            | 3               | 8,674           | 8,155           |
| London Bridge & West<br>Bermondsey | 3               | 9,627           | 9,681           |
| Newington                          | 3               | 11,658          | 9,836           |
| North Walworth                     | 3               | 8,001           | 8,333           |
| St George's                        | 2               | 4,858           | 4,539           |

#### Borough & Bankside



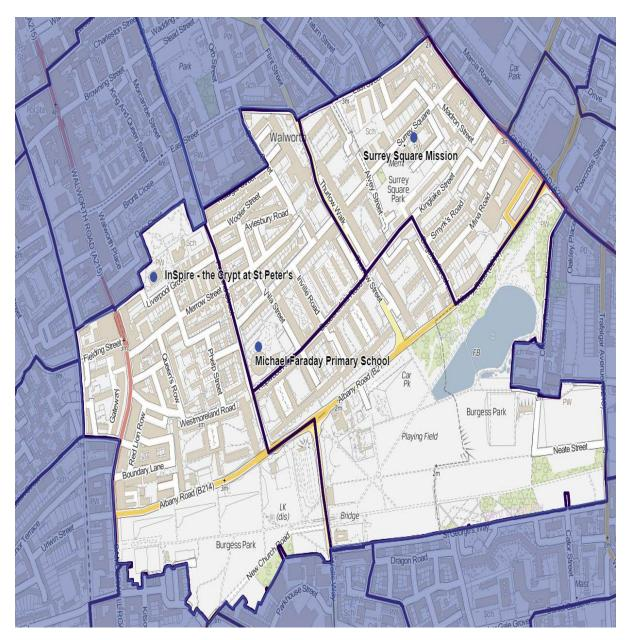
| Borough & Bankside             | Address                     | Electorate | Status   |
|--------------------------------|-----------------------------|------------|----------|
| Bankside House                 | 24 Sumner Street, London,   | 2,483      |          |
|                                | SE1 9JA                     |            | Existing |
| Queensborough Community Centre | Scovell Road, London, SE1   | 1,975      |          |
|                                | 1QQ                         |            | Existing |
| Blackfriars Settlement         | 1 Rushworth Street, SE1 ORB | 1,751      | Existing |

#### Chaucer



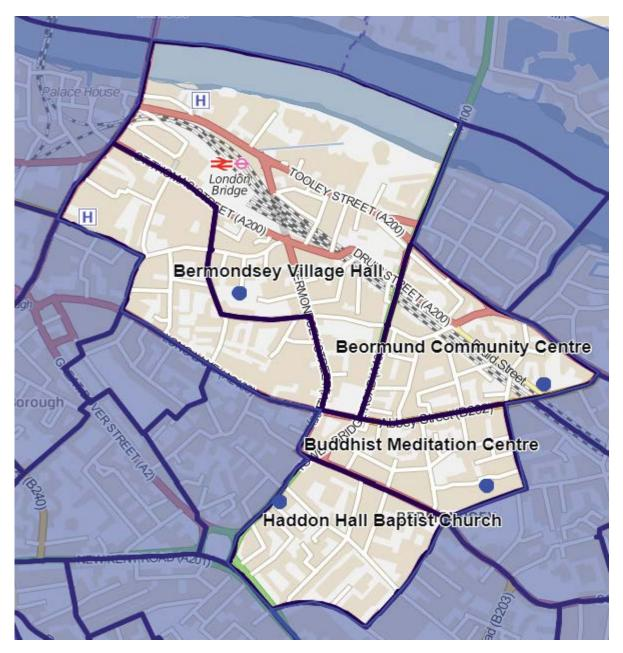
| Chaucer                     | Address                              | Electorate | Status   |
|-----------------------------|--------------------------------------|------------|----------|
| Tabard Gardens TMC Hall     | 3 Hankey Place, SE1 4BQ              | 1,130      | Existing |
| South London Mission        | Central Hall, 256 Bermondsey St,     | 2,164      |          |
|                             | SE1 3UJ                              |            | Existing |
| The Doundhouse              | Corner of Cardinal Bourne St & Great | 2,062      |          |
| The Roundhouse              | Dover Street, SE1 4EH                |            | Existing |
| Rockingham Community Centre | Falmouth Rd/Rockingham St, SE1 6RQ   | 2,192      | Existing |
|                             | 211 Borough High Street London SE1   | 2,395      |          |
| John Harvard Library        | 1JA                                  |            | Existing |

#### Faraday



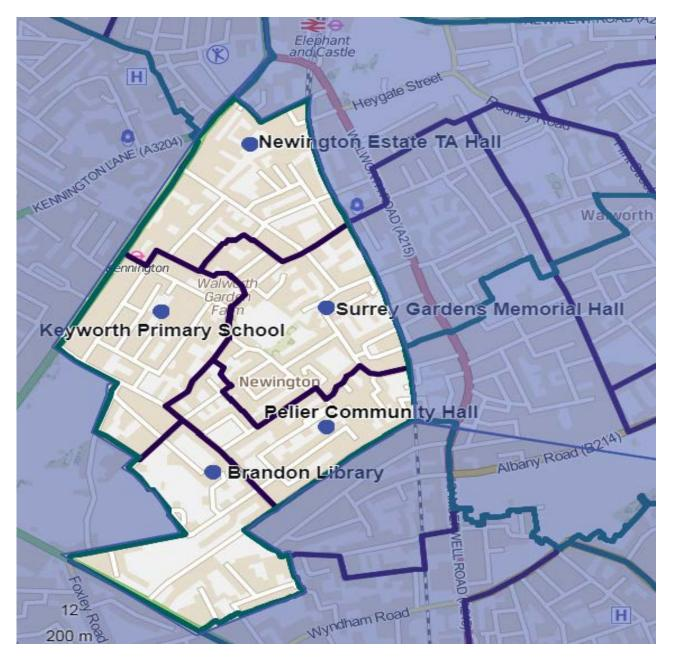
| Faraday                           | Address                        | Electorate | Status   |
|-----------------------------------|--------------------------------|------------|----------|
| Surrey Square Mission             | 16 Surrey Square, London,      | 2,340      |          |
|                                   | SE17 2JU                       |            | Existing |
| Michael Faraday Primary School    | Portland Street, (Hopwood Road | 1,997 &    |          |
| (Double)                          | entrance), SE17 2HR            | 1507       | Existing |
| InSpire - the Crypt at St Peter's | Liverpool Grove, SE17 2HH      | 2,311      | Existing |

#### London Bridge & West Bermondsey



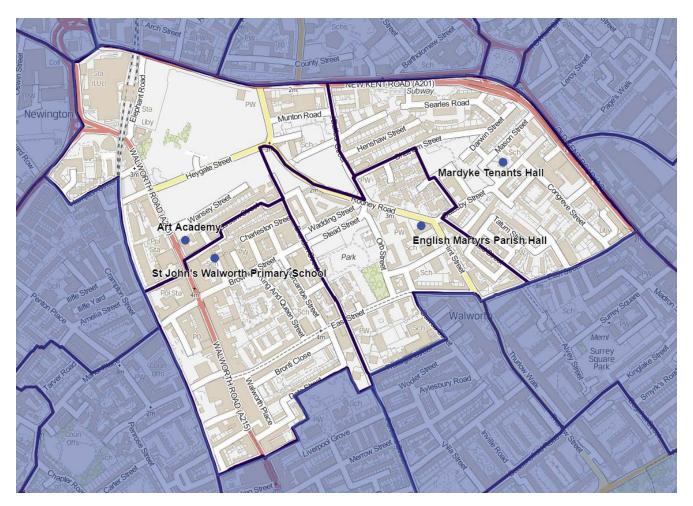
| London Bridge & West             |                               | Electorate |          |
|----------------------------------|-------------------------------|------------|----------|
| Bermondsey                       | Address                       |            | Status   |
| Bermondsey Village Hall (Double) | Kirby Grove, London, SE1 3TD  | 1965 &     |          |
| Bernonusey village Hall (Double) | KINDY Grove, London, SEI STD  | 2,049      | Existing |
| Beormund Community Centre        | 177 Abbey Street, London,     | 2,327      |          |
|                                  | SE1 2AN                       |            | Existing |
| Kagyu Samye Dzong Buddhist       | 15 Cree Deed Lander SE1C 2CA  | 2,013      |          |
| Meditation Centre                | 15 Spa Road, London, SE16 3SA |            | Existing |
| Haddon Hall Baptist Church       | 22 Tower Bridge Road, SE1 4TR | 1,327      | Existing |

#### Newington



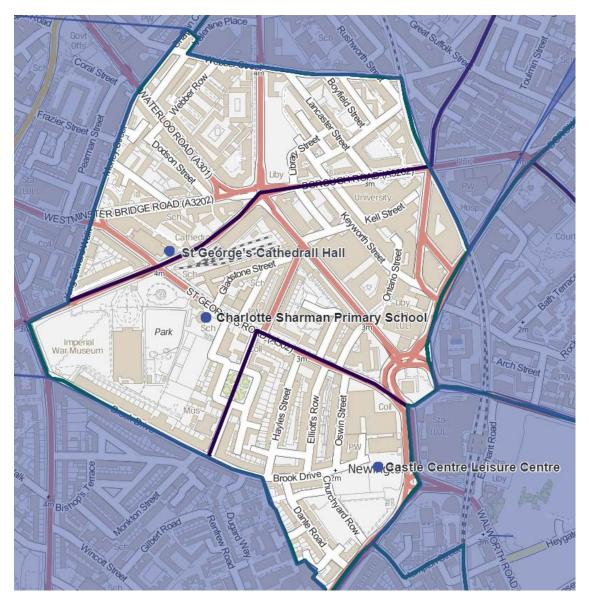
| Newington                    | Address                  | Electorate | Status   |
|------------------------------|--------------------------|------------|----------|
| New in step Estate TA Hell   | 77 Canterbury Place,     | 2,426      |          |
| Newington Estate TA Hall     | SE17 3AD                 |            | Existing |
| Surrey Gardens Memorial Hall | Penrose Street, SE17 3DW | 1,701      | Existing |
| Keyworth Primary School      | Faunce Street, SE17 3TR  | 1,981      | Existing |
| Brandon Library              | 17 Maddock Way, London,  | 2,280      |          |
|                              | SE17 3NH                 |            | Existing |
| Pelier Community Hall        | 19 Hillingdon Street,    | 1,448      |          |
|                              | SE17 3UL                 |            | Existing |

#### North Walworth



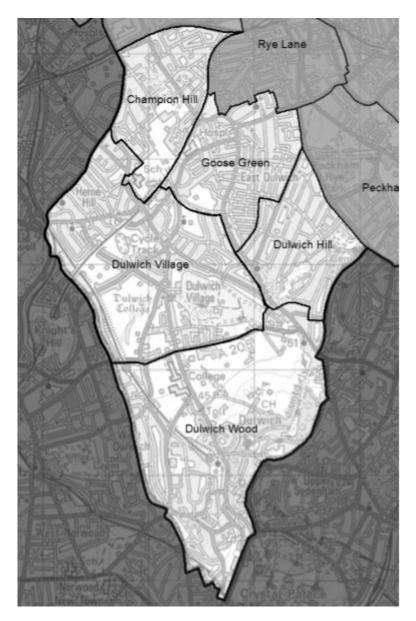
| North Walworth               | Address                    | Electorate | Status   |
|------------------------------|----------------------------|------------|----------|
| Mardyke Tenants Hall         | Mason Street, SE17 1HH     | 2,412      | Existing |
| Frankala Martura Dariah Hall | Stead Street, Wadding St   | 1,723      |          |
| English Martyrs Parish Hall  | Entrance, SE17 1RA         |            | Existing |
| St John`s Walworth C of E    | Larcom Street, London,     | 2,388      |          |
| Primary School               | SE17 1NQ                   |            | Existing |
| Art Academy @ Former         | 155 Walworth Road, London, | 1,810      |          |
| Newington Library            | SE17 1RS                   |            | New      |

#### St George's



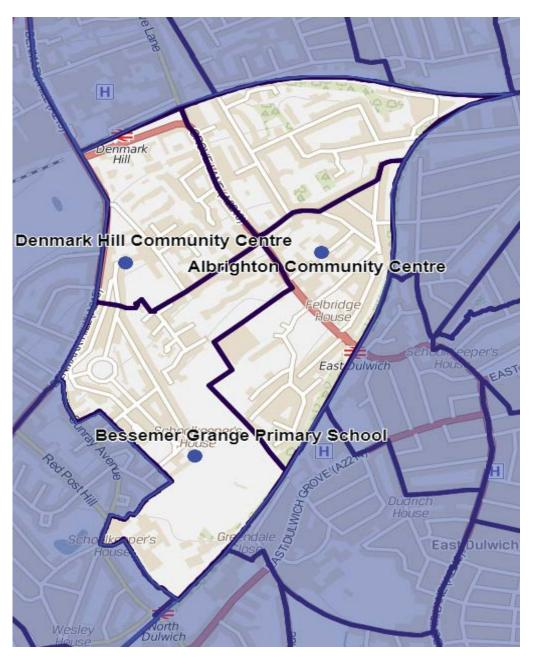
| St George's                  | Address                        | Electorate | Status   |
|------------------------------|--------------------------------|------------|----------|
| Charlotte Sharman Primary    | West Square, London SE11 4SN   | 1,126      |          |
| school                       |                                |            | Existing |
| St George's Cathedral Hall   | Westminster Bridge Road,       | 2,285      |          |
|                              | London SE1 7HY                 |            | New      |
| Castle Centre leisure Centre | 2 St Gabriel Walk, London, SE1 | 1,128      |          |
|                              | 6FG                            |            | New      |

# South Southwark



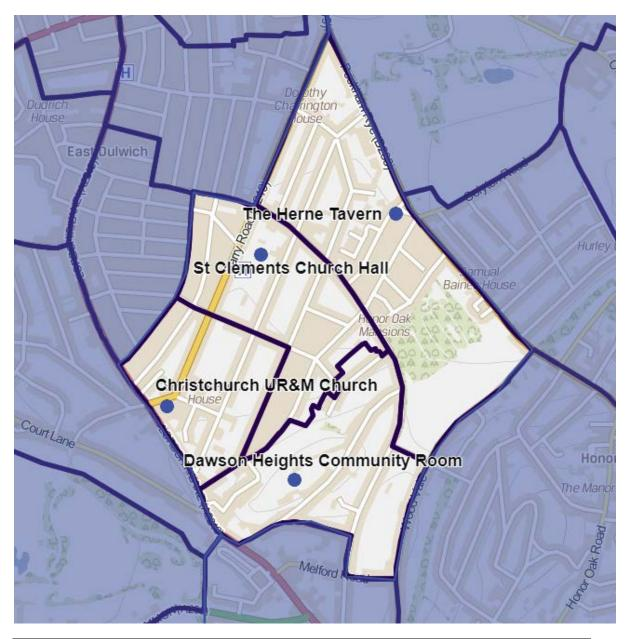
| Ward Name       | Number of Cllrs | 2015 Electorate | 2017 Electorate |
|-----------------|-----------------|-----------------|-----------------|
| Champion Hill   | 2               | 7,291           | 6,877           |
| Dulwich Hill    | 2               | 7,419           | 7,037           |
| Dulwich Village | 2               | 7,891           | 7,760           |
| Dulwich Wood    | 2               | 7,436           | 7,372           |
| Goose Green     | 3               | 10,779          | 10,284          |

#### **Champion Hill**



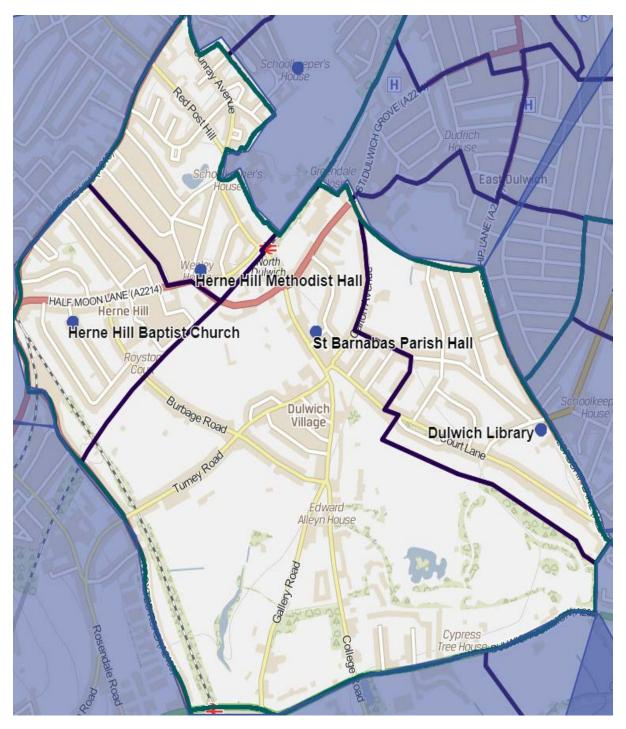
| Champion Hill                  | Address                    | Electorate | Status   |
|--------------------------------|----------------------------|------------|----------|
| Bessemer Grange Primary School | Dylways, London, SE5 8HP   | 1,779      | Existing |
| Denmark Hill Community centre  | Blanchedowne, Denmark Hill | 1,310      |          |
|                                | Estate, SE5 8HL            |            | Existing |
| Albrighton Community Centre    | 37 Albrighton Road, East   | 2,211 &    |          |
| (Double)                       | Dulwich, SE22 8AH          | 1,577      | Existing |

#### **Dulwich Hill**



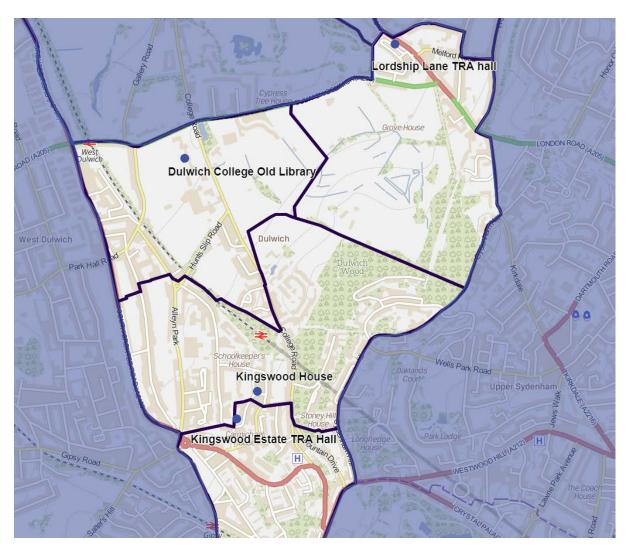
| Dulwich Hill                     | Address                      | Electorate | Status   |
|----------------------------------|------------------------------|------------|----------|
| The Herne Tavern                 | 2 Forest Hill Road, SE22 ORR | 2,074      | Existing |
| St Clements Church Hall          | 140 Friern Rd, Dulwich,      | 1,980      |          |
|                                  | London SE22 0AY              |            | Existing |
| Dawson Heights Community<br>Room | Ladlands, Dawson Heights     | 1,751      |          |
|                                  | Estate, Overhill Road, SE22  |            |          |
|                                  | 0PW                          |            | New      |
| Christchurch UR&M Church         | 263 Barry Road, SE22 OJT     | 1,232      | Existing |

#### **Dulwich Village**



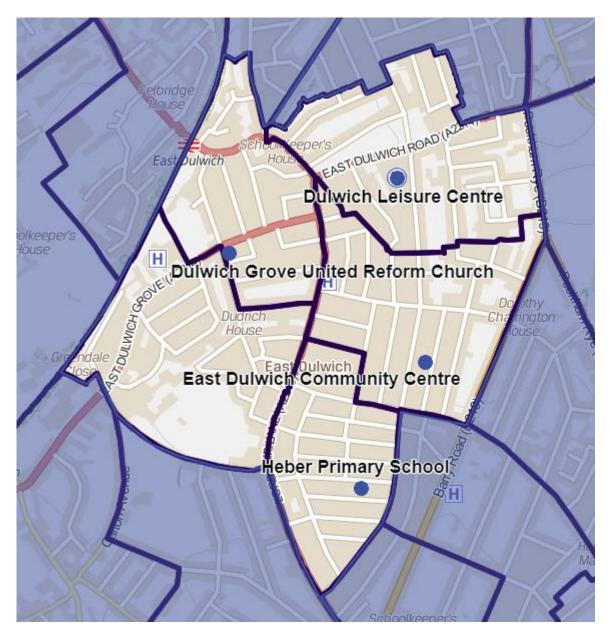
| Dulwich Village           | Address                      | Electorate | Status   |
|---------------------------|------------------------------|------------|----------|
| Herne Hill Methodist Hall | Half Moon Lane, SE24 9JG     | 2,205      | Existing |
| Herne Hill Baptist Church | Half Moon Lane, SE24 9HU     | 1,740      | Existing |
| St Barnabas Parish Hall   | 23 Dulwich Village, SE21 7BT | 2,217      | Existing |
| Dulwich Library           | 368 Lordship Lane, SE22 8NB  | 1,598      | Existing |

#### **Dulwich Wood**



| Dulwich Wood                | Address                     | Electorate | Status   |
|-----------------------------|-----------------------------|------------|----------|
| Lordship Lane TRA Hall      | Lordship Lane, SE22 8NZ     | 1,897      | Existing |
| Kingswood House             | Seeley Drive, SE21 8QR      | 2,127      | Existing |
| Kingswood Estate TRA Hall   | Telfer House, Seeley Drive, | 2,319      |          |
|                             | London, SE21 8QW            |            | Existing |
| Dulwich College Old Library | Dulwich Common, SE21 7LD    | 1,029      | Existing |

#### **Goose Green**



| Goose Green                   | Address                      | Electorate | Status   |
|-------------------------------|------------------------------|------------|----------|
| Dulwich Leisure Centre        | 2b Crystal Palace Road, SE22 | 2,580      |          |
|                               | 9HB                          |            | New      |
| Dulwich Grove United Reformed | Fast Dubuish Crows (F22 901) | 1,541 &    |          |
| Church (Double)               | East Dulwich Grove, SE22 8RH | 1,781      | Existing |
| East Dulwich Community Centre | 46-64 Darrell Road, SE22 9NL | 2,448      | Existing |
| Heber Primary School          | Heber Road, SE22 9LA         | 1,934      | Existing |